1105 E ADAMS ST Place ID 273 HHM ID 30963





Aug 2017 Image ID 30973

**IDENTIFICATION** 

Parcel ID 28222

Owner RAMIREZ JORGE ALBERTO MUNOZ

**Legal description** LOT 7 & 8 BLK 94 BROWNSVILLE ORIGINAL TOWNSITE (VOL 5 PG 13

DESCRIPTION

**Type** Building - Commercial - Commercial block - One-part commercial block

Stylistic influences Border Brick

General architectural One-story one-part commercial block with Border Brick stylistic influences. The building has no windows description and a string of double-door entries topped by rectangular transoms on the front and side facades, facing the street. Constructed of brick, the building has a corner pilaster and corbelling under the flat roof.

**ROOF** 

Roof shape Flat

DOORS AND WINDOWS

Door types Double door primary entrance, Multiple

Door features Transom light

**HISTORY** 

Current use Vacant

Year built 1880

Source for year built Plaque

Source for historic name Plaque

Coordinates: 25.9030036, -97.4972047

Exterior wall materials Brick

Stories 1

Historic use Hide vard Source for historic use Plaque

Historic name Fernandez Hide Yard

History notes 2000 History: A bone and hide yard operated by Miguel Fernandez, adjunct to his successful mercantile

business. 2000 Significance: One of the few remaining resources in the survey area associated directly with the ranching and farming industries of late 19th century Rio Grande Valle; a good example of the application of the Border Brick style to a commercial property. 2000 Biblio: Bay p. 98;

National Register.

**INTEGRITY** 

Additions None visible

Alterations None visible

NRHP aspects of Workmanship, Feeling, Association,

integrity Setting, Location, Materials, Design

PRIOR DESIGNATIONS

Prior priority ranking High

**Prior local designations** Brownsville Historical Trail, Brownsville Heritage Trail

Prior survey ID 242 Prior photo ID Roll 11:Frame 23

Designation notes National Register: 1990 (Miguel

Fernandez Hide Yard).

RECOMMENDATIONS

Priority ranking High

Recommended local Primary local site

Prior NRHP designations Individually listed on NRHP

designations

Recommended state RTHL

designations

Recommended NRHP Recommended contributing to an NRHP

designations district NRHP criteria A, C

NRHP level of Local

significance

NRHP areas of Commerce, Architecture

significance

NRHP period of 1890-1940

significance


Recommendation notes Brownsville Historic District



Aug 2017 Image ID 30973




Aug 2017 Image ID 30970



Aug 2017 Image ID 30969



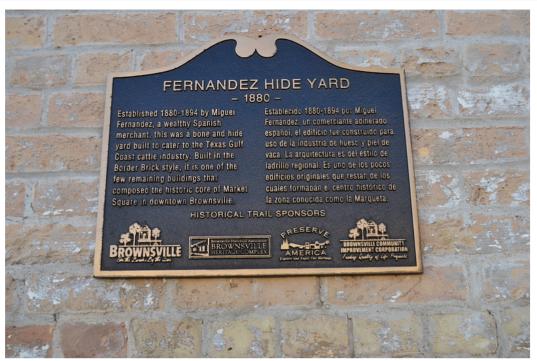
Aug 2017 Image ID 30971




Aug 2017 Image ID 30972



Aug 2017 Image ID 30974



Aug 2017 Image ID 30975



Aug 2017 Image ID 30976



Aug 2017 Image ID 30977